
LEGEND:

GEND:	
	ST. JOHN'S SENIOR NATIONAL SCHOOL
	EPOXY ROAD SURFACE
	FOOTPATH
	CARRIAGEWAY
	GRASS AREA / VERGE
•	PENCIL BOLLARD
•	SCHOOL AHEAD SIGN
٥	BLACK BOLLARDS
	PROPOSED KERBLINE
	EXISTING KERB LINE

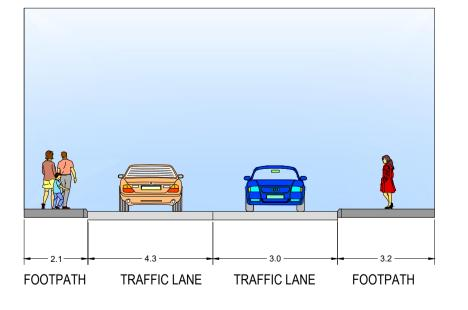
Football Club







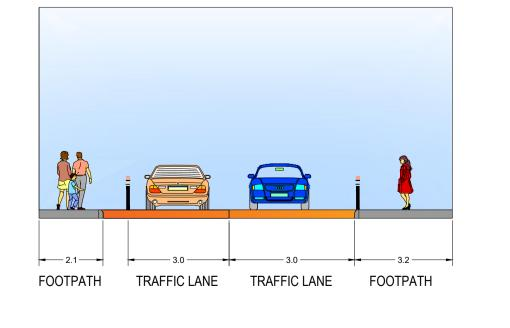




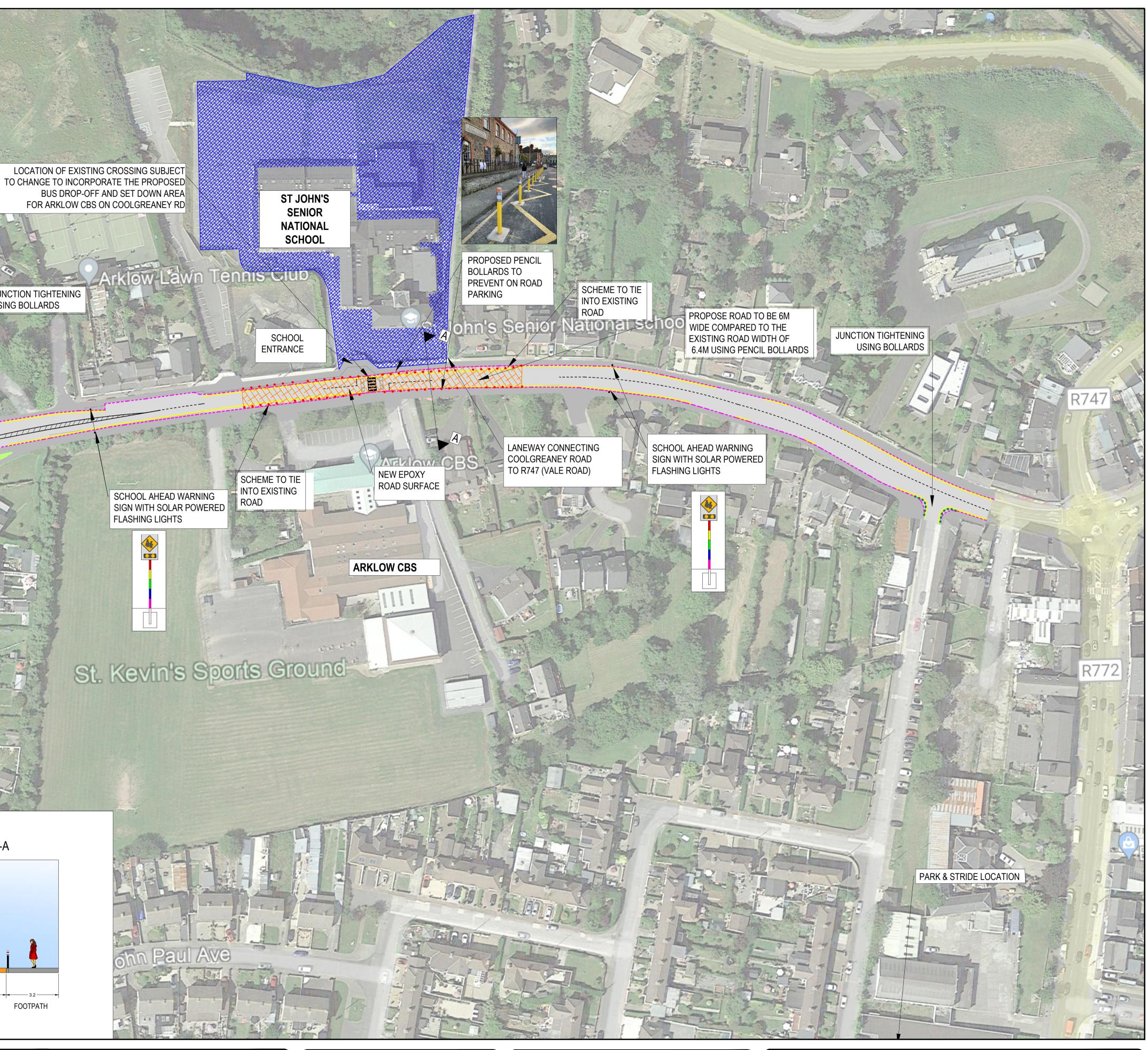




PROPOSED CROSS SECTION A-A







Classon House Dundrum Business Park, Dundrum Road, Dublin 14,

Phone: +353 1 485 1400 Email: info@jbbarry.ie

Ireland

Notes

DO NOT SCALE, use figured dimensions only.

All levels are referred to Ordnance Survey Datum, Malin Head. This drawing is the property of the National Transport Authority, Ireland. It is a confidential document and must not be copied, used, or its contents divulged without prior written consent. This document should not be relied on or used in circumstances other than those for which it was originally prepared. Barry Transportation accepts no responsibility for this document to any other party other than the party by whom it was commissioned commissioned.

$\left \right $	Rev.	Date	Drawn	Description	Chk'o	l Appr.	Project Title:	WCC Safer To School		Status:	
							Drawing Title:	St. John's Preferred Option		S3	
	D 04	40/00/0000	15.4				Designed: NN	File Name:	Drowing No.		
┢	P04 P03	10/02/2023 20/01/2023		ISSUED FOR INFORMATION ISSUED FOR INFORMATION	NN NN	DO'K DO'K	Drawn: JM	StJohn's_Preferred_Option B	Drawing No. 22412-BTL-XX-XX-DR-CE-00051		Rev:
┢	P02	17/01/2023		ISSUED FOR INFORMATION	NN	DO'K	Approved: DO'K	Scale at A1: 1:500			P04
t	P01	05/01/23	JM	ISSUED FOR INFORMATION	NN	DO'K	Checked: NN	Date: 10/02/2023			